Biol. Rev. (2023), pp. 000–000. doi: 10.1111/brv.12985

The rise of hyperabundant native generalists threatens both humans and nature

Jonathan H. Moore^{1,2†}, Luke Gibson^{1,*}, Zachary Amir³, Wirong Chanthorn⁴, Abdul Hamid Ahmad⁵, Patrick A. Jansen^{6,7}, Calebe P. Mendes³, Manabu Onuma⁸, Carlos A. Peres^{2,9} and Matthew Scott Luskin^{3,10†,*}, □

ABSTRACT

In many disturbed terrestrial landscapes, a subset of native generalist vertebrates thrives. The population trends of these disturbance-tolerant species may be driven by multiple factors, including habitat preferences, foraging opportunities (including crop raiding or human refuse), lower mortality when their predators are persecuted (the 'human shield' effect) and reduced competition due to declines of disturbance-sensitive species. A pronounced elevation in the abundance of disturbance-tolerant wildlife can drive numerous cascading impacts on food webs, biodiversity, vegetation structure and people in coupled human-natural systems. There is also concern for increased risk of zoonotic disease transfer to humans and domestic animals from wildlife species with high pathogen loads as their abundance and proximity to humans increases. Here we use field data from 58 landscapes to document a supra-regional phenomenon of the hyperabundance and community dominance of Southeast Asian wild pigs and macaques. These two groups were chosen as prime candidates capable of reaching hyperabundance as they are edge adapted, with gregarious social structure, omnivorous diets, rapid reproduction and high tolerance to human proximity. Compared to intact interior forests, population densities in degraded forests were 148% and 87% higher for wild boar and macaques, respectively. In landscapes with >60% oil palm coverage, wild boar and pig-tailed macaque estimated abundances were 337% and 447% higher than landscapes with <1% oil palm coverage, respectively, suggesting marked demographic benefits accrued by crop raiding on calorie-rich food subsidies. There was extreme community dominance in forest landscapes with >20% oil palm cover where two pig and two macaque species accounted for >80% of independent camera trap detections, leaving <20% for the other 85 mammal species > 1 kg considered. Establishing the population trends of pigs and macaques is imperative since they are linked to cascading impacts on the fauna and flora of local forest ecosystems, disease and human health, and economics (i.e., crop losses). The severity of potential negative cascading effects may motivate control efforts to achieve ecosystem integrity, human health and conservation objectives. Our review concludes that the rise of native generalists can be mediated by specific types of degradation, which influences the ecology and conservation of natural areas, creating both positive and detrimental impacts on intact ecosystems and human society.

¹School of Environmental Science and Engineering, Southern University of Science and Technology, 1088 Xueyuan Blvd, Nanshan, Shenzhen, China

²School of Environmental Sciences, University of East Anglia, Norwich Research Park, Norwich, NR4 7TJ, UK

³School of Biological Sciences, University of Queensland, Brisbane, St Lucia, Queensland 4072, Australia

⁴Department of Environmental Technology and Management, Faculty of Environment, Kasetsart University, 50 Ngamwongwan Road, Jatujak District, Bangkok 10900, Thailand

⁵Institute for Tropical Biology and Conservation, Universiti Malaysia Sabah, Jalan UMS, Kota Kinabalu 88400, Malaysia

⁶Department of Environmental Sciences, Wageningen University, Droevendaalsesteeg 4, Wageningen 6708 PB, Netherlands

⁷ Smithsonian Tropical Research Institute, Roosevelt Ave. Tupper Building – 401, Panama City 0843-03092, Panama

⁸National Institute for Environmental Studies, 16-2 Onagava, Tsukuba-City 305-8506, Japan

⁹Instituto Juruá, R. Ajuricaba, 359 – Aleixo, Manaus 69083-020, Brazil

¹⁰Centre for Biodiversity and Conservation Science, University of Queensland, St Lucia, Queensland 4072, Australia

^{*} Authors for correspondence: L. Gibson (Tel.: +86 075588018051: E-mail: biodiversity@sustech.edu.cn) and M.S. Luskin (Tel.: +61 0412915923; E-mail: mattluskin@gmail.com).

[†]Authors contributed equally.

Key words: abundance, camera trapping, edge effects, fragmentation, hunting, plant-animal interactions, trophic cascades, wildlife ecology.

CONTENTS

I.	Introduction	2
	(1) Disturbance-tolerant wildlife	
	(2) Wildlife in degraded habitats	3
II.	Wildlife hyperabundance	
	(1) Definition	
	(2) Drivers of hyperabundance	
	(3) Hyperabundance globally	3
	(4) Hyperabundance in Southeast Asia	
	(5) Study species	
	(6) Research questions and hypotheses	
III.	Methods	
	(1) Approach	
	(2) Study area	
	(3) Extracting standardised covariates to describe study areas	
	(4) Macaques and wild boar density estimates	
	(5) Pig and macaque abundance among landscapes	
13.7	(6) Local pig and macaque abundance within landscapes	7
IV.	Results on hyperabundance in southeast asia (1) Densities	7 7
	(2) Community dominance	
	(3) Landscape-level determinants of hyperabundance	
	(4) Local determinants of hyperabundance	8
V.	The causes and consequences of hyperabundance	
• •	(1) Pig and macaque hyperabundance	8
	(2) Degraded forest and agricultural food subsidies	
	(3) Other factors supporting hyperabundance	
	(4) Consequences of wildlife hyperabundance for forests	
	(5) Consequences of wildlife hyperabundance for humans	
	(6) Managing hyperabundant wildlife	0
VI.	Knowledge gaps and caveats	1
	(1) The roles of predators, competitors, and hunting	
	(2) Caveats	
	Conclusions	
	Acknowledgements	
	References	
Χ.	Supporting information	b

I. INTRODUCTION

(1) Disturbance-tolerant wildlife

There are numerous reasons why native wildlife thrives near humans and human-modified landscapes, including favourable habitat features, foraging opportunities or reduced predation and competition (Gaynor *et al.*, 2019; Filgueiras *et al.*, 2021). Native terrestrial mammals are sustained in a variety of human-natural systems, where they are part of food webs, contribute to ecosystem processes and in turn provide humans with ecosystem services (Apfelbeck *et al.*, 2020; Collins, Magle & Gallo, 2021). These positive impacts are balanced by deleterious effects

if wildlife poses risks to humans and livestock, such as direct attacks, via zoonotic diseases, or damage to crops or other products (Luskin et al., 2017b, 2021b; Gibb et al., 2020). Human tolerance of wildlife also depends on conservation threat levels. For example, Critically Endangered pangolins (Manis javanica) are tolerated in Singapore despite elevated zoonotic disease risks (IUCN, 2019; Nursamsi et al., 2023), while Least Concern civets and bats hosting viral pathogens, including Nipah, SARS and likely COVID-19, may not be tolerated (Yu et al., 2018; Gibb et al., 2020; Dehaudt et al., 2022; Dunn et al., 2022). The densities of human commensal wildlife also shape attitudes towards the species and the magnitude of their positive or negative impacts.

(2) Wildlife in degraded habitats

Over 70% of the world's remaining forests are within 1 km of an edge (Haddad *et al.*, 2015). The increasing proportion of edge habitat negatively affects forest specialists and increases access for hunters, who preferentially target large-bodied vertebrates (Peres, 2001; Benítez-López *et al.*, 2017). While many species respond negatively to forest edges, a subset of generalist species can thrive in these degraded areas, particularly those species that can exploit disturbed and human-modified habitats and resources (Gibson, 2011; Luskin *et al.*, 2017*b*). These 'winners' can even reach hyperabundance, greatly exceeding natural densities supported by undisturbed habitats and consequently produce negative impacts on other native fauna and flora (Filgueiras *et al.*, 2021).

II. WILDLIFE HYPERABUNDANCE

(1) Definition

We define hyperabundance in native mammals as at least a doubling of their long-term population density, compared with similar habitats, that is driven by non-natural, human-caused conditions. This definition takes into account the known variation in densities within species that span multiple ecosystems (e.g. grasslands *versus* deciduous forests) or when they are closely tied to predator—prey dynamics (Berryman, 1992). Species like rodents with *r*-selected life histories (prolific reproduction, high mortality, short-lived) may appear predisposed to hyperabundance since they can double their populations within a single year (Fryxell, Sinclair & Caughley, 2014), but we reserve the term hyperabundance for situations with persistently elevated densities across multiple years (e.g. Gibson *et al.*, 2013; Moore *et al.*, 2022).

(2) Drivers of hyperabundance

Wildlife hyperabundance in degraded landscapes can arise through several processes. Species traits associated with hyperabundance may include being habitat and dietary generalists that naturally thrive in ecotones and edges, or species with high fecundity whose populations can respond to changing resources or withstand hunting pressure (Terborgh & Estes, 2013; Filgueiras *et al.*, 2021). Hyperabundance is also found in species that leave natural areas to exploit anthropogenic food subsidies (i.e. crop raiding) and in species considered unpalatable due to food taboos or that are uninteresting for the pet and medicine trade (Oro *et al.*, 2013; Luskin *et al.*, 2014, 2017*b*).

(3) Hyperabundance globally

Examples of hyperabundance can be found in a variety of species and ecosystems, indicating this is a global phenomenon (Fig. 1). Hyperabundant native generalists are often associated with humans and cause severe ecological damage

(Estes et al., 2011; Luskin et al., 2017b) and alter plant and animal diversity (Estes et al., 2011; Terborgh & Estes, 2013; Dirzo et al., 2014; Ivey et al., 2019). Hyperabundant species may also be associated with human—wildlife conflict such as crop raiding (Luskin et al., 2014; Taylor et al., 2016), property damage (Barrios-Garcia & Ballari, 2012), and outbreaks of zoonotic diseases such as rabies and Lyme disease (Levi et al., 2012; Gibb et al., 2020). There is an especially urgent need for a large-scale synthesis to understand the patterns, drivers, and consequences of hyperabundant generalist species in regions suffering high rates of biodiversity loss, habitat degradation, and histories of zoonotic disease emergence, all of which may be aggravated by high human population densities.

(4) Hyperabundance in Southeast Asia

Hyperabundance in Southeast Asia is poorly understood (Amir et al., 2022a). To date, clear results have only been reported for Malayan field rats (Rattus tiomanicus) on manmade islands (Moore et al., 2022), wild boar (Sus scrofa) in one forest in Peninsular Malaysia (Ickes, 2001; Luskin et al., 2017b), and sporadic reports suggesting high densities of long-tailed macaques (Macaca fascicularis) that require management in Peninsular Malaysia (Choong et al., 2021). There are no clear regional trends for pigs and macaques and these taxa are actually presumed to be declining in most accounts (Luskin & Ke, 2017; Luskin et al., 2018, 2021b, 2023; Keuling & Leus, 2019; Ke & Luskin, 2019; Ruppert et al., 2022; Hansen et al., 2023). In Southeast Asia, there are reports of wild boars and bearded pigs Sus barbatus benefiting from oil palm but these all arose from singlelandscape studies. Studies at Pasoh Forest Reserve in Peninsular Malaysia (Ickes, Dewalt & Appanah, 2001; Luskin et al., 2017b), Sumatra (Luskin et al., 2014), and Sabah, Borneo (Love et al., 2017) have shown positive responses of wild boars and bearded pigs to oil palm. There is equally as much work suggesting wild boars and bearded pigs are declining in the region (Harrison et al., 2016; Luskin et al., 2018) with the lethal onslaught of African Swine Fever threatening extirpations and extinctions (Luskin et al., 2021b, 2023). For macaques, recent work suggested that pig-tailed macaques Macaca nemestrina are increasingly threatened, leading to the IUCN Red List upgrading their threat status from Vulnerable to Endangered, i.e. the opposite of hyperabundance (Ruppert et al., 2022).

(5) Study species

We chose to focus on four pig and macaque species that have importance ecologically, culturally, and/or economically. These species are also the most frequently detected in camera trapping studies in Southeast Asia, together often accounting for >50% of detections: wild boar (Sus scrofa), bearded pig (Sus barbatus), pig-tailed macaque (Macaca nemestrina) and long-tailed macaque (Macaca fascicularis). These species possess several characteristics that make them prime candidates for

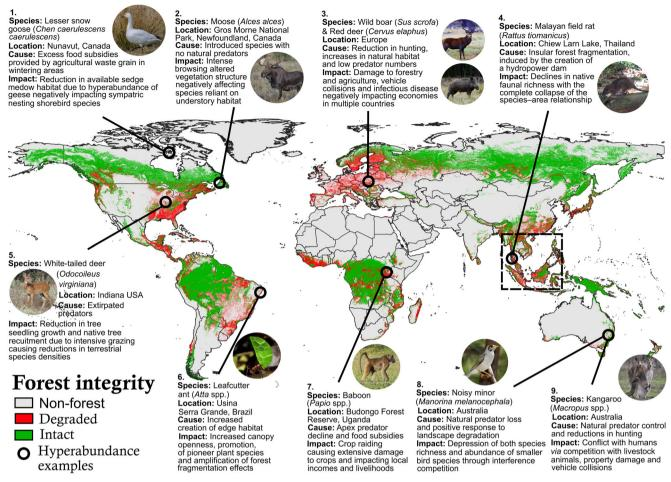


Fig. 1. Examples of hyperabundant native wildlife. The dashed square indicates our study area. Colours on the map represent the Forest Landscape Integrity Index (FLII), which incorporates forest size, distance to edge, degree of fragmentation, and logging, with a range of 0 (most disturbed) to 10 (most undisturbed). Degraded forest was defined as cells with FLII scores from 0 to <7 (red) and intact forest as scores from 7 to 10 (green) using data generated by Grantham *et al.* (2021). Oil palm is shown in purple. References for examples of hyperabundance: 1, Flemming *et al.* (2019); 2, Rae *et al.* (2014); 3, Valente *et al.* (2020); 4, Moore *et al.* (2022); 5, Shelton *et al.* (2014); 6, Meyer *et al.* (2009); 7, Taylor *et al.* (2016); 8, Melton *et al.* (2021); 9, Wilson & Edwards (2019).

reaching hyperabundance: they have generalist omnivorous diets, are found in disturbed forests, and exhibit rapid reproductive rates (Love *et al.*, 2017; Luskin & Ke, 2017; Ruppert *et al.*, 2018, 2022; Ke & Luskin, 2019; Hansen *et al.*, 2020; Luskin *et al.*, 2023). These traits could potentially allow their populations to respond rapidly to changes in food, predation, and competition, and all four species are gregarious and group living and thus may be able to achieve higher densities than territorial solitary animals.

Establishing the population trends of pigs and macaques is imperative since they are linked to cascading impacts on the fauna and flora of local forest ecosystems, and human health and economics (Bueno *et al.*, 2011; Gibson *et al.*, 2014; Luskin *et al.*, 2014, 2017*b*; Cuevas *et al.*, 2020). Pigs (*Sus* spp.) and macaques (*Macaca* spp.) host high pathogen loads and are known to carry several diseases, including brucellosis, leptospirosis, Nipah, tuberculosis and Japanese encephalitis (discussed further in Section V.5). These species also share high

rates of immune similarity with humans, with recent evidence of simian malaria outbreaks in Central Kalimantan, Indonesia (Lee *et al.*, 2011; Barrios-Garcia & Ballari, 2012; Setiadi *et al.*, 2016) acting as disease reservoirs and providing considerable potential for zoonotic disease transfer to humans (Plowright *et al.*, 2017; Shah *et al.*, 2018; Gibb *et al.*, 2020).

(6) Research questions and hypotheses

Here we investigate if abundance is related to environmental variables (e.g. elevation) or disturbance variables (e.g. edges, logging, oil palm). We hypothesise that (i) macaque abundance will be positively related to all types of habitat degradation since they are edge specialists and rarely hunted; (ii) wild boar abundance will be unrelated to degraded habitats since they are edge specialists and are hunted to variable extents throughout the region; (iii) bearded pigs will be

negatively related to all types of degraded habitats since they are not considered edge specialists but are found in fragmented and logged forests and are actively hunted in their core range in Borneo; and (iv) oil palm might be driving pig and macaque densities in nearby forests, as crop-raiding pigs have been argued to benefit from oil palm kernel food subsidies in three previous studies at the individual-landscape level and macaques are edge-specialist frugivores. For all relationships, we predict that macaques will show stronger associations to habitat measured at local scales (\sim 1 km²) and pigs at larger scales (20 km²) because pigs are more vagrant and exhibit less site fidelity (Melletti & Meijaard, 2017). We also verify if habitat associations gleaned from camera trap detections are also present in independent studies estimating densities.

III. METHODS

(1) Approach

We used a multi-scale approach because these adaptable species may respond differentially to local and landscape-level factors and adjust their movements and home range sizes (Thornton, Branch & Sunquist, 2011; Hansen *et al.*, 2020). First, we collated published density estimates to determine the drivers and absolute magnitude of changes in pig and macaque densities. Second, we utilised published camera trapping records to examine whether pigs and macaques show community dominance in degraded forests and near oil palm plantations at the landscape scale (comparing landscapes). Finally, we utilised new camera trapping records to test whether pigs and macaques became hyperabundant in degraded forests near plantations at the local scale (within landscapes).

(2) Study area

Our study area was defined as mainland Southeast Asia, Sumatra and Borneo for all landscape-level and camera-level analysis (Fig. 2A), excluding Java, the Philippines and anything east of Wallace's line. This study area was selected to match areas that share relatively consistent natural habitat conditions with predominately evergreen tropical forests and include the native distributions of at least three of our four study species (see online supporting information, Fig. S1).

For our landscape-level analyses of published densities and relative abundances in camera trapping, the exact sampling locations were obtained from the methods sections of published studies, or, when unavailable, we extracted coordinates from the study map (see Table S1 for density estimates and Tables S2 and S3 for relative abundance). If positional accuracy was a concern, we contacted the original authors for these details. Most camera trapping deployments covered large areas (10–1000 km²) and were not arranged in a perfect grid or circle. To account for the lack of precision in

identifying the exact sampling area centroids, we generated covariates describing the landscapes within a 20 km radius (1256 km²) using Geographic Information System (GIS) zonal statistics in the spatial analysis software QGIS (see Table S4 for sources of covariates used in generating species abundance estimates; Fig. S2). For the local-scale analyses from camera-level capture histories, we extracted covariates describing the areas within a 1 km radius (~3.14 km²) of each camera. This distance was chosen as intermediate between the average home range size estimates for wild boars and macaques and has been used for studies focused on either genus (José-Domínguez, Savini & Asensio, 2015; Rayan & Linkie, 2020).

(3) Extracting standardised covariates to describe study areas

We focused on two covariates in testing the underlying drivers of pig and macaque hyperabundance and/or community dominance (Table S4). We used the Forest Landscape Integrity Index (FLII) values with 300 m pixel resolution to assess the influence of habitat degradation (edges, fragmentation, and logging; Grantham *et al.*, 2021). The FLII (hereafter 'forest integrity') is a globally consistent landscape-level index that incorporates forest loss, logging, and edges, as well as inferred effects from fragmentation and the loss of connectivity and is scaled between values of 0 = most degraded to 10 = most intact. Next, we quantified the percentage cover of oil palm in our study landscapes using the CRISP 2015 land cover map of Southeast Asia (Miettinen, Shi & Liew, 2016). This GIS layer includes 18 landscape types (including oil palm) at 250-m resolution.

There are various benefits and errors when integrating spatial covariates from many studies into standardised and consistent GIS layers. In particular, there may be some inaccuracies when extracting covariates from older studies (pre-2010) using GIS layers created after 2015, especially for the dynamic landscapes of Southeast Asia. However, the GIS layers we used rely upon numerous remote-sensing images obtained over multiple years and are the most robust sources currently available. For example, a pre-2010 study in an intact forest landscape may have suffered extensive clearing and oil palm establishment since 2010, and thus our method may incorrectly describe these coordinates as degraded with oil palm, when in fact at the time it was intact forest. Given recent ongoing clearing outpacing any reforestation in the study region, the direction of this bias is almost always to overestimate disturbance-sensitive species' presence in degraded areas, which reduces our statistical power. As a result, we likely underestimate true effect sizes, thereby yielding results that should be considered conservative.

(4) Macaques and wild boar density estimates

We collated published densities of pigs and macaques using a Web of Knowledge search performed with the search terms including common and scientific names AND dens* AND

1469188s, 0, Downloaded from https://onlinelibrary.wiely.com/doi/10.1111/brv.12985 by University Of East Anglia, Wiley Online Library on [19.06/2023]. See the Terms and Conditions (https://onlinelibrary.wiely.com/terms-and-conditions) on Wiley Online Library for rules of use; OA articles are governed by the applicable Creative Commons Licenson

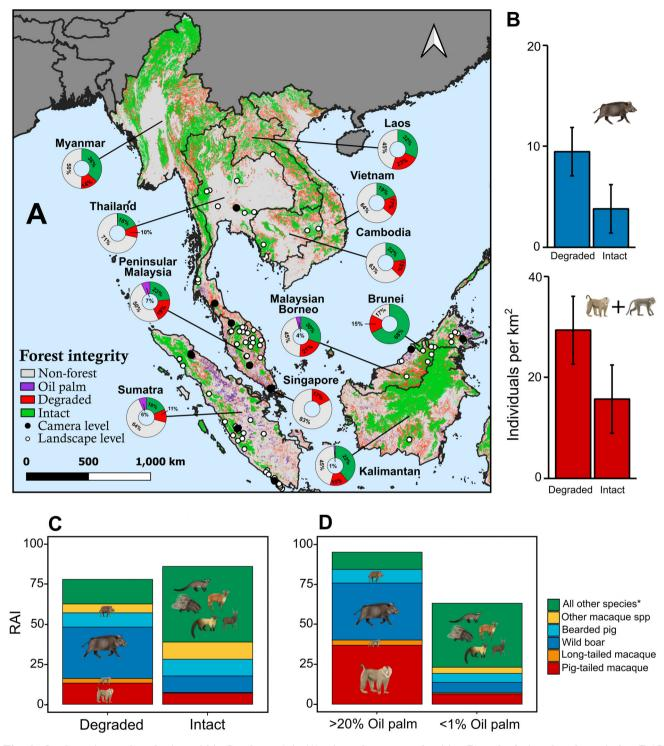


Fig. 2. Study region and study sites within Southeast Asia (A), pig and macaque densities (B) and relative abundance index (RAI; independent photographs per 100 trap nights) in camera trapping studies (C, D). We compared RAI between degraded [Forest Landscape Integrity Index (FLII) 0 to <7) and intact landscapes (FLII 7–10) (C) and between areas with high (>20%) and low (<1%) oil palm cover (D). In (A), the doughnut charts depict the percentage of each landscape classification per country. (B) provides the mean \pm S.E.M for 44 and 19 published density estimates of wild boar (top) and long-tailed and pig-tailed macaques (bottom), respectively, across the study region. In (C) and (D), stacked bar charts show the average estimated RAI per species from 117 published camera trapping studies. *All other species includes 80 terrestrial vertebrates >1 kg. Statistical tests and box plots for (B–D) are presented in Figs S4–S6.

Asia. We also investigated citations within the identified papers for density estimates and included any suitable papers. This resulted in 23 density estimates for macaques (nine for pig-tailed macaques and 14 for long-tailed macaques), across 13 landscapes from 14 publications. We found a total of 79 density estimates for wild boar across 41 landscapes from 47 publications; there were no bearded pig density estimates so they were excluded from this analysis (Table S1). We estimated mean densities in intact and degraded forests using linear mixed-effects models (LMMs) with the R-package lme4 (Bates et al., 2015), with landscape included as a random effect to account for multiple observations from the same area. As there are relatively few density observations for macaques, we grouped pig-tailed and longtailed macaques (same genus and with similar diets/behaviour) and included both species and landscape as random effects (Table S5). We feel it is appropriate to pool these two species in this analysis. We note that the original density estimates did not all employ standardised sampling or analytical methods and this could introduce additional noise.

(5) Pig and macaque abundance among landscapes

We examined the landscape-level predictors of pig and macaque abundance using capture rates from published camera trapping studies in Southeast Asia (Fig. 2C, D). We identified published camera trapping studies using a Web of Knowledge search performed with the criteria 'camera trap' AND any of our study countries, as well as Asia*, Malay*, Thai*, Sumatr* and Born*. We also performed the same search in *Google* to locate grey literature and academic theses. We retained studies that used unbaited camera deployments in forest, and which reported the full species capture lists (number of independent photographs of all mammals >1 kg) and the trapping effort (trap nights) (Tables S2 and S3). We refer to the area sampled as a 'landscape', which was usually a national park, production forest, or collection of nearby forest patches, and our final sample size was 164,055 detections of 89 species from 43 studies and 58 landscapes. We used 20-km radius buffers to extract landscape covariates providing average forest integrity values and landscape-scale percentage oil palm cover. We used published camera trap data to assess relationships between pig and macaque capture rates and landscape covariates (forest integrity and % oil palm cover). We used generalised linear mixed models (GLMMs) with the number of independent captures as the response variable (count data, assuming Poisson distribution), controlling for sampling effort as a model offset, and including 'landscape' as a random effect. Significance was assessed using the z-value and Satterthwaite approximations for degrees of freedom using *lmerTest* in R (Kuznetsova, Brockhoff & Christensen, 2017). Since we make comparisons within species and using similar sampling protocols, we assume that detectability does not vary systematically with our covariates, and therefore infer that differences in capture rates reflect true differences in abundance. We also used relative abundance index (RAI) from the

published camera trap data to run LMMs to assess community dominance of pigs and macaques. Our RAI comparisons were performed by separating forest integrity into two groups [high (values 7-10) and low forest integrity (0 to <7)] and separating oil palm landscapes into high (area>20%) and low oil palm cover (area <1%), and we ran separate LMMs for all four pig and macaque species.

(6) Local pig and macaque abundance within landscapes

We conducted 20 new camera trapping sessions in 10 landscapes in Thailand (two sites), Peninsular Malaysia (two sites), Singapore (one site), Sumatra (three sites) and Borneo (two sites) to assess the effects of local habitat characteristics on relative abundances (see Table S6 and Appendix S1 for site description and trap deployment details). We produced detection history matrices using the total number of individuals detected within a sampling occasion of 3 days to reduce zero-inflation, and spatially resampled all cameras into hexagonal grid cells of equal size (0.86 km², hereafter 'sampling units') to satisfy spatial independence (Fig. S3; see Appendix S1 for detailed methods; Rayan & Linkie, 2016). Habitat covariates were averaged when there were multiple cameras within the same cell. We used hierarchical N-mixture (NM) models to estimate the relative abundance of pigs and macaques while accounting for imperfect detection using the pcount() function in unmarked in R (Royle, 2004; Fiske & Chandler, 2011). NM models provide an unbiased relative abundance metric (hereafter 'estimated abundance'), allowing for robust comparisons across multiple surveys for species that cannot be identified individually (Royle, 2004). We included 'landscape' as a fixed effect to account for three landscapes sampled over multiple trapping sessions and included sampling effort as a fixed effect on the detection probability formula to account for multiple cameras in the same grid cell (Table S7). We ran the same NM models for all species and tested if estimated abundance varied with forest integrity and percentage of oil palm plantations within 1 km of each camera.

IV. RESULTS ON HYPERABUNDANCE IN SOUTHEAST ASIA

(1) Densities

Population densities of wild boar were 148% higher (LMM: $t_{50.1} = -2.35$, P = 0.023) in degraded landscapes (mean \pm S.E.M = 9.5 \pm 1.9 individuals/km²) compared with intact landscapes (3.8 \pm 2.4 individuals/km²) (Fig. 2B; see Fig. S4 for results of statistical tests). Macaques (both species combined) were 87% higher (LMM: $t_{15.2} = -2.03$, P < 0.059) in degraded landscapes (29.4 \pm 5.9 individuals/km²) compared with intact landscapes (15.7 \pm 6.7 individuals/km²) (Fig. 2B). Pig-tailed macaques, when considered separately, showed densities 69.7% higher in degraded

landscapes (24.1 ± 6.7) compared with intact landscapes (14.2 ± 0.7) (LMM: $t_2 = -13.33$, P < 0.005; Table S5). Long-tailed macaques could not be modelled separately due to insufficient data from intact forest sites for a statistical test but the mean density for degraded landscapes was 520% higher with 31 individuals/km² compared to 5 individuals/km² for intact forest.

(2) Community dominance

When comparing communities from intact *versus* degraded forest landscapes, the community dominance of pigs and macaques (i.e. the total RAI of the four focal species) rose from 32.7% to 73.2% of all independent captures, and when comparing low (<1%) to high (>20%) oil palm cover, the community dominance of pigs and macaques rose from 30.4% to 88.7% (Fig. 2C,D; see Tables S8 and S9 and Figs S5 and S6 for data from individual species). These shifts in community dominance were driven both by higher detection rates of the four generalist species and lower detection rates of forest specialists (Fig. 2C, D). In fact, pooled detections of the other 85 wildlife species >1 kg were 63.9% lower in degraded landscapes (LMM: $t_{65} = 2.95$, P < 0.004; Fig. 2C) and 75.5% lower in high (>20%) oil palm cover landscapes (LMM: $t_{56} = 2.88$, P < 0.005; Fig. 2D).

(3) Landscape-level determinants of hyperabundance

When examining habitat relationships using Poisson GLMMs with detections as a response variable and the continuous landscape-level predictors we found strong but not entirely consistent patterns. Long-tailed macaques showed a negative relationship with forest integrity (GLMM: z=5.81, P=0.002), while bearded pigs showed a significant positive relationship with forest integrity (GLMM: z=3.94, P=0.008). There were no significant relationships between forest degradation and wild boar or pig-tailed macaques (Fig. 3C). Relationships between the percentage oil palm in the landscape and wild boar and long-tailed macaque abundance were significantly positive (GLMM: P < 0.01 for both species) while no significant relationship was found for pigtailed macaques or bearded pigs (Fig. 3D).

(4) Local determinants of hyperabundance

At the local scale, the estimated abundance from NM models was higher for three of the four species when sites with the minimum and maximum observed forest degradation were compared: wild boar = +196% 95% confidence interval (CI) = 195.6-197.3%), long-tailed macaque = +456.7% (95% CI = 437.4-476.7%) and pig-tailed macaque = 62.9% (95% CI = 62-63.9%; all NM: z = <-5, P < 0.0001) (Fig. 3A). However, abundance was 77.8% (95% CI = 76.3-79.3%) lower for bearded pigs at the most degraded sites (z = 8.5, P < 0.0001; Table S7). Estimated abundance was higher for all four species when comparing between landscapes with the

minimum (<1%) and maximum (>60%) observed oil palm cover [wild boar = +336.7% (95% CI = 306.5–369.3), bearded pig = +655.3% (95% CI = 571.1–750.1), long-tailed macaque = +9036.8% (95% CI = 8899.8–9175.9%), pigtailed macaque = +447.3% (95% CI = 426.6–468.7; all NM: z = >15, P < 0.0001; Fig. 3B; Table S7].

V. THE CAUSES AND CONSEQUENCES OF HYPERABUNDANCE

(1) Pig and macaque hyperabundance

We document the hyperabundance of pigs and macaques across Southeast Asia. The *Sus* and *Macaca* genera now comprise the majority of all terrestrial vertebrates detected on camera traps in disturbed forests, constituting 73.2% and 88.7% of all captures in degraded forests and landscapes with >20% oil palm cover, respectively. These results show strong community dominance. Examples of hyperabundant native generalists can be found globally, including baboons in Africa, mesopredator release in North America and deer and pig species in Europe. Hyperabundance is often triggered by a reduction in top-down control by native predators, or by the presence of food subsidies, especially for disturbance-tolerant species and high-fecundity species (Rae, Whitaker & Warkentin, 2014; Luskin *et al.*, 2017*b*; Flemming *et al.*, 2019; Valente *et al.*, 2020).

Based on our definition of hyperabundance in mammals, describing the elevated numbers of Southeast Asia's pigs and macaques as hyperabundance is warranted for several reasons. First, our comparisons are limited to habitats that are predominantly tropical evergreen forests and include many observations from the same landscapes. Second, our study includes observations extending over more than 20 years, suggesting the observed trends are not ephemeral. Third, neither pigs nor macaques fit cleanly into either r- or K-selected life histories. Compared to similarly sized species, pigs are able to reproduce rapidly producing up to two large litters per year under ideal conditions with plentiful resources (Bywater et al., 2010; Croft et al., 2020) while also being comparatively long-lived (Fryxell et al., 2014). Fourth, we identify in situ anthropogenic environmental drivers including habitat degradation and food subsidies from oil palm plantations as deviations from natural long-term conditions.

(2) Degraded forest and agricultural food subsidies

At the landscape scale, habitat associations with forest degradation were unclear for wild boar and pig-tailed macaques, whereas long-tailed macaques performed better in degraded landscapes and bearded pigs performed worse. High oil palm coverage (>20%) elevated the abundance of both wild boar and long-tailed macaques. Densities at the landscape scale were also higher in degraded habitats for both wild boar and macaques. At the local scale, which considered the 3.14 km² areas around cameras, habitat degradation and

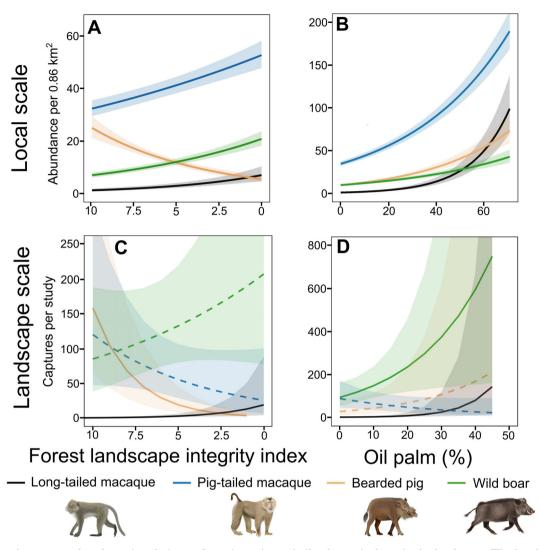


Fig. 3. Pig and macaque abundance in relation to forest integrity and oil palm agriculture in the landscape. The local-scale panels (A, B) show estimated abundance per 0.86 km^2 hexagonal grid cell across 10 newly sampled landscapes in Southeast Asia from N-mixture detection-corrected hierarchical modelling with covariates measured within 1 km of each camera. The landscape-scale panels (C, D) show estimated detections per study from generalised linear mixed models (GLMMs) with covariates averaged over 20 km radius study areas (N = 117 published data sets). Solid lines indicate a significant trend (P < 0.05), and shaded regions show 95% confidence intervals. Note forest integrity is descending so that intact landscapes are on the left and more degraded landscapes are on the right.

oil palm cover were consistently associated with elevated population abundance of wild boar and macaques. The positive association between bearded pigs and forest integrity, both within and across landscapes, may suggest a preference for primary forest adjacent to oil palm plantations. This is supported by a previous study in Borneo showing that bearded pigs utilise oil palm landscapes but prefer adjacent forested areas for a wider range of their behaviours (Love et al., 2017). Taken together, our results likely reflect both that degraded areas have higher densities of pigs and macaques, and that mobile individuals (and groups) within these landscapes prefer edges near oil palm, as opposed to forested areas further from edges.

Our results documenting the highest pig and macaque densities near oil palm plantations align with other work in Malaysia showing abnormally high wildlife abundances within forest fruit gardens (Moore et al., 2016). This suggests that supplementary food can release wildlife from natural bottom-up regulation imposed by resource scarcity, which may be especially important in Southeast Asian forests where the fruiting phenology of most canopy trees shows a supraannual masting cycle (Curran & Leighton, 2000). Only certain habitat-generalist species can access food subsidies beyond forest edges, such as those provided by oil palm plantations, so there may be asymmetric competition with other herbivores. Habitat and dietary generalists such as pigs and

macaques that thrive in ecotones frequently raid cultivated crops, and consume both native plant material and human refuse from farmers living within oil palm landscapes (Bieber & Ruf, 2005; Barrios-Garcia & Ballari, 2012), likely out-competing deer, tapirs, and other vertebrate herbivores and omnivores in these degraded habitats.

(3) Other factors supporting hyperabundance

There are three other reasons for the success of pigs and macaques in degraded forest landscapes. First, both pigs and macaques have high fecundity, allowing them to exploit resources rapidly, tolerate hunting pressure, and recover quickly from disturbances. Second, large mammalian predators often avoid degraded habitats and oil palm, indirectly benefitting prey species capable of exploiting those same areas (Brodie, Giordano & Ambu, 2015; Luskin, Albert & Tobler, 2017a). Third, pigs and macaques are rarely targeted by hunters throughout regions where Islamic religious practices are observed, since the Halal diet forbids pork and fanged animals, including macaques (Luskin *et al.*, 2014). The exception is areas in Borneo occupied by the Dayak people who often hunt bearded pigs (Luskin *et al.*, 2014; Kurz *et al.*, 2021, 2023).

(4) Consequences of wildlife hyperabundance for forests

Our findings have important conservation implications. Hyperabundant omnivorous ungulates and primates can alter vertebrate food webs through direct predation of smaller animals such as rodents, reptiles and birds (Ruppert, Mansor & Shahrul Anuar, 2014; Ruppert et al., 2018; Law, Ruppert & Holzner, 2018), disturb nesting sites (Mori et al., 2021), exert exploitative competition of a shared resource (Ilse & Hellgren, 1995; Barrios-Garcia & Ballari, 2012) and induce indirect effects through degradation of understory structure (Luskin et al., 2019, 2021a; Mori et al., 2021). Altered understory structure occurs through intense soil disturbance and direct seed/seedling predation (Bueno et al., 2011; Cuevas et al., 2020) and promotes the spread of invasive plant species (Fujinuma & Harrison, 2012), facilitates liana proliferation on host trees (Luskin et al., 2019), and alters tree diversity (Luskin et al., 2017b, 2021a). Further, pig soil disturbances in their invasive range are thought to impact carbon storage potential by driving greenhouse gas emissions representing up to 0.4% of annual land-use and forestry emissions (Terborgh & Estes, 2013; Dirzo et al., 2014; Chanthorn et al., 2019; O'Bryan et al., 2021), and there is little reason to suggest that their hyperabundance within native ranges would not produce similar levels of emissions. The sustained hyperabundance of pig and macaque populations in degraded forests and near oil palm plantations may deplete natural forest tree seeds during a mast, thus reducing seedling recruitment and future forest regeneration, and thereby undermining the strategy of predator satiation (Janzen, 1974; Curran & Leighton, 2000; Jia et al., 2018; Luskin et al., 2019, 2021a;

Williams *et al.*, 2021). The influence of hyperabundant macaques on biotic communities is less well understood, but we note that their seed-dispersal capacity appears to be limited for large-seeded plant species (Nakashima & Sukor, 2010).

(5) Consequences of wildlife hyperabundance for humans

The hyperabundance of pigs and macaques also has important impacts on humans, since they drive economic damage from crop-raiding and display highly aggressive behaviour towards humans, even in urban settings (Priston & McLennan, 2013; Luskin et al., 2017b; Ilham et al., 2017; Balasubramaniam et al., 2020). Pigs are an amplifying host in which zoonotic viruses can modify for transmission to humans, whereas macaques can act as both reservoirs and amplifiers. The rise of pigs and macaques has been implicated in a higher potential for zoonotic disease transmission (Gibb et al., 2020). For instance, zoonotic diseases such as malaria Plasmodium knowlesi have a geographic range limited by their mosquito vectors and simian hosts (Moyes et al., 2014), but as landscapes become increasingly degraded zoonotic host populations both expand and also increase their proximity to humans, elevating disease risk. This is evident in Malaysian Borneo where human malaria outbreaks - mediated by macaques as zoonotic carriers (Fornace et al., 2016) – have increased. Cases of the zoonotic disease monkeypox have increased throughout 2022; this virus was first named and classified from samples taken from long-tailed macaques in Denmark in 1958 (Magnus et al., 2009; Liu et al., 2022). Nipah is spread by wild boars in Malaysia and Singapore (Yu et al., 2018), and tick-borne disease transfer from wild boars occurs in Europe (Hrazdilová et al., 2021; Castillo-Contreras et al., 2022). Both species also carry a variety of helminths (e.g. parasitic worms) that plague human health in developing countries. Domestic livestock are also threatened by disease transfer from pigs, including African swine fever and foot-and-mouth disease (Denstedt *et al.*, 2021).

(6) Managing hyperabundant wildlife

Hyperabundant species can impact humans and local fauna and flora in a multitude of negative ways, requiring extensive control measures (Taylor *et al.*, 2016; Wilson & Edwards, 2019; Moore *et al.*, 2022). There are significant efforts to manage hyperabundant pig and macaque populations in Malaysia, Singapore and Indonesia (Luskin *et al.*, 2014; Lamperty *et al.*, 2023). Population control through cage trapping, culling, hunting and sterilisation may be effective when adequate resources are available (Priston & McLennan, 2013; Luskin *et al.*, 2014; Croft *et al.*, 2020). However, the high fecundity of these species makes control difficult as success (e.g. >50% population decline) would require high-intensity management for prolonged if not indefinite periods (Annapragada *et al.*, 2021).

Management efforts to limit pig and macaque access to oil palm have largely failed. Luskin et al. (2017b) describe an attempt by the FELDA oil palm company to prevent wild boar from killing oil palm seedlings in Peninsular Malaysia. They constructed a 1 m trench with 1.5 m solid metal sheeting mounted vertically above the trench and stretching along approximately 5 km of the forestplantation edge. Within weeks the trench had flooded, the pigs enjoyed these areas as pseudo-wallows, and then they dug underneath or pushed over the compromised fence. Macaque species can similarly negotiate fencing with ease (Mysterud & Rolandsen, 2019). Likewise, as semi-natural buffer zones between forests and plantations are also likely to be advantageous for pigs and macaques, such 'designer landscapes' are unlikely to improve the situation (Reidy, Campbell & Hewitt, 2008; Koh, Levang & Ghazoul, 2009). Another focus should be on limiting further oil palm expansion into surrounding intact forests, and instead exploiting already disturbed areas (Luskin & Potts, 2011). Long-term monitoring data focused on species abundance are essential to assessment of baseline population levels and of the effectiveness of ongoing management techniques. In the meantime, we recommend the prevention of future development of agriculture within close proximity to intact forests which could provide food subsidies to generalist species.

VI. KNOWLEDGE GAPS AND CAVEATS

(1) The roles of predators, competitors, and hunting

The role of hyperabundant native generalists in providing supplementary prey for carnivores has received little attention, nor has the role of hyperabundant native generalists on competitors, except for rodents on island fragments in Thailand (Moore et al., 2022). Likewise, there is little known regarding the role of hunting in controlling pig and macaque populations, although this has been attempted for macagues in Peninsular Malaysia, and Dayak hunters in Sarawak nearly extirpated bearded pigs from a small forest adjacent to oil palm (Harrison et al., 2016). Especially poignant in the region is the role of religion and culture in shaping hunting, wildlife abundance, and cascading impacts on forest ecology (Kurz et al., 2021, 2023). Further research should also focus on the potential cascading impacts imposed by hyperabundant pigs and macaques in Southeast Asia, including their effects on vegetation structure, faunal communities, and human-wildlife conflicts. There is also an urgent need to improve disease monitoring of these species in this region, especially at edges where they are most likely to interact with domestic animals and humans. Further work on the topdown control of pigs and macaques is required to understand fully the mechanisms driving hyperabundance of generalist species in tropical forest regions (Amir, Sovie Luskin, 2022b; Hendry et al., 2023).

(2) Caveats

Some trade-offs were required in collating this data set for larger Asian vertebrates to make regional inferences. Data sources vary in quality and in the methodology used to generate the values we included in our synthesis. We sought to overcome this by triangulating results using different forms of analysis to increase confidence in the trends reported. We advise that conditions may change rapidly due to disease (e.g. African swine fever), changes in harvesting (macaque capture for medical testing) or lethal management. For example, both *S. scrofa* and *S. barbatus* populations have crashed recently due to African swine fever outbreaks across the region (Luskin *et al.*, 2023). The rapid spread of this disease could have been aided by the high population densities reported here.

VII. CONCLUSIONS

- (1) The wildlife origins of the COVID19 pandemic and alarming recent work (Gibb *et al.*, 2022) show that generalist mammals persisting in human-modified ecosystems often host high pathogen loads and pose serious zoonotic disease risks, emphasising the importance of new research in these areas.
- (2) We reviewed the evidence for two key generalist groups in Southeast Asia, a biodiversity and zoonotic disease risk hotspot. Specifically, we examined population trends for pigs and macaques, which are known zoonotic disease reservoirs. We show that these species are more common in most degraded areas, but the most pronounced increases to a level we consider hyperabundant were contingent on the nearby presence of oil palm agriculture in the landscape. This supports a dominant role of food subsidies in non-forested areas shaping wildlife outcomes inside forests, as opposed to increased foraging or habitat quality of degraded forest themselves. These results are likely generalizable to coupled human—natural environments abound across the globe (Goheen, 2016).
- (3) These results can inform conservation and epidemiological work in Southeast Asia, and our approach of synthesizing camera trap data can be replicated for other species and regions.

VIII. ACKNOWLEDGEMENTS

The research was funded by the Smithsonian Institution's ForestGEO program, Nanyang Technological University, the University of Queensland (UQ), National Geographic Society (NGS) from Committee for the Research and Exploration #9384–13. Support was provided by Fauna and Flora International – Indonesia programme, Institution Conservation Society (ICS)—Solok Selatan Wahana Konservasi Masyarakat, the Leuser International Foundation (LIF). We thank Yayasan Sabah, the Sabah Forest Department, the Sabah Biodiversity Council, and the Danum Valley

Management Committee, Glen Renolds, Jedediah Brodie, Katie Doehla, and Tombi Karolus for permission to conduct and help with fieldwork at Danum Valley. We acknowledge the Smithsonain Institute and the Tropical Ecology Assessment and Monitoring (TEAM) network for funding data collection at Pasoh, as well as Yao Tse Leong and the Forest Research Institute Malaysia (FRIM) for permission to work at Pasoh. We thank Mohizah Bt. Mohamad, Januarie Kulis and the Sarawak Forestry Department for permission to conduct fieldwork at Lambir Hills and the NTU field ecology course for help collecting data. We thank Shawn Lum, Adrian Loo, Max Khoo, Ben Lee, Jasyln Chan, Alexis Goh, and NParks for permission and help with fieldwork in Singapore. We thank Anuttara Nathalang, Sarayudh Bunyavejchewin, Ronglarp Sukmasuang, Felise Gutierez, Chris Scanlon for permission and help at Khao Yai and Khao Ban Tat. In Sumatra, we thank Wido Rizqi Albert, Matthew Linkie, Yoan Dinata, Hariyo Wibisono and HarimauKita for help facilitating fieldwork, and we thank Edi Siarenta Sembiring, Tarmizi and Eka Ramadiyanta, Salpayanri, Iswandri Tanjung and Chris Decky for assistance with fieldwork. We thank the members of the Ecological Cascades Lab at the University of Queensland and all anonymous reviewers for comments that improved previous drafts. Original artwork was provided courtesy of T. Barber from Talking Animals. L. G. was supported by the China Thousand Young Talents Program (K18291101), Shenzhen Government (Y01296116), and the High-level Special Funding of the Southern University of Science and Technology (G02296302, G02296402). M. S. L. was supported by an Australian Research Council Discovery Early Career Researcher Award (ARC DECRA #DE210101440). Open access publishing facilitated by The University of Queensland, as part of the Wiley - The University of Queensland agreement via the Council of Australian University Librarians.

IX. REFERENCES

- References identified with an asterisk (*) are cited only within the supporting information.
- *AFENDI, N., RACHMAWAN, D. & GUMERT, M. D. (2011). The long-tailed macaques of Karimunjawa (Macaca fascicularis karimondjiwae): a small and isolated subspecies threatened by human-macaque conflict. In Monkeys on the Edge: Ecology and Management of Long-Tailed Macaques and their Interface with Humans, pp. 343–361. Cambridge University Press, Cambridge.
- *Ahrestani, F. S. (1999). Population Density Estimates for Mammalian Herbivores in Bhadra Wildlife Sanctuary, South India. State University of New York, College of Environmental Science and Forestry, Syracuse.
- AMIR, Z., MOORE, J. H., NEGRET, P. J. & LUSKIN, M. S. (2022a). Megafauna extinctions produce idiosyncratic Anthropocene assemblages. *Science Advances* **3**, eabq2307.
- AMIR, Z., SOVIE, A. & LUSKIN, M. S. (2022b). Inferring predator-prey interactions from camera traps: a Bayesian co-abundance modeling approach. *Ecology and Evolution* 12, e9627.
- *Anggraeni, I. W. S., Rinaldi, D. & Mardiastuti, A. (2013). Population and habitat of long-tailed macaque (*Macaca fascicularis*). in Wonorejo Mangrove Ecotourism, Surabaya. *Bonorowo Wetlands* 3, 459–479.
- Annapragada, A., Brook, C. E., Luskin, M. S., Rahariniaina, R. P., Helin, M., Razafinarivo, O., Ambinintsoa Ralaiarison, R., Randriamady, H. J., Olson, L. E. & Goodman, S. M. (2021). Evaluation of tenrec population

- viability and potential sustainable management under hunting pressure in North-Eastern Madagascar. *Animal Conservation* **24**, 1059–1070.
- APFELBECK, B., SNEP, R. P., HAUCK, T. E., FERGUSON, J., HOLY, M., JAKOBY, C., MACIVOR, J. S., SCHÄR, L., TAYLOR, M. & WEISSER, W. W. (2020). Designing wildlife-inclusive cities that support human-animal co-existence. *Landscape and Urban Planning* 200, 103817.
- *AVINANDAN, D., SANKAR, K. & QURESHI, Q. (2008). Prey selection by tigers (Panthera tigris tigris). in Sariska Tiger Reserve, Rajasthan, India. Journal of the Bombay Natural History Society 105, 247–254.
- *AZIAN, J. (2006). Mammal diversity and conservation in a secondary forest in peninsular Malaysia. *Biodiversity and Conservation* 15, 1013–1025.
- *AZLAN, J. & ENGKAMAT, L. (2006). Camera trapping and conservation in Lambir Hills National Park, Sarawak. *The Raffles Bulletin of Zoology* **54**, 469–475.
- BALASUBRAMANIAM, K. N., MARTY, P. R., SAMARTINO, S., SOBRINO, A., GILL, T., ISMAIL, M., SAHA, R., BEISNER, B. A., KABURU, S. S. K., BLISS-MOREAU, E., ARLET, M. E., RUPPERT, N., ISMAIL, A., SAH, S. A. M., MOHAN, L., ET AL. (2020). Impact of individual demographic and social factors on human-wildlife interactions: a comparative study of three macaque species. Scientific Reports 10, 21991.
- Barrios-Garcia, M. N. & Ballari, S. A. (2012). Impact of wild boar (Sus scrofa) in its introduced and native range: a review. Biological Invasions 14, 2283–2300.
- BATES, D., MÄCHLER, M., BOLKER, B. & WALKER, S. (2015). Fitting linear mixedeffects models using Ime4. Journal of Statistical Software 67, 1–48.
- *Beaudrot, L., Ahumada, J., O'Brien, T. G. & Jansen, P. A. (2019). Detecting tropical wildlife declines through camera-trap monitoring: an evaluation of the tropical ecology assessment and monitoring protocol. *Opx* 53, 126–129.
- Benítez-López, A., Alkemade, R., Schipper, A. M., Ingram, D. J., Verweij, P. A., Eikelboom, J. A. J. & Huijbregts, M. A. J. (2017). The impact of hunting on tropical mammal and bird populations. *Science* **356**, 180–183.
- *Bernard, H., Brodie, J. F., Giordano, A. J., Ahmad, A. H. & Sinun, W. (2013). Bornean felids in and around the Imbak Canyon Conservation Area, Sabah, Malaysia. *CAT News* **58**, 44–46.
- Berryman, A. A. (1992). The origins and evolution of predator-prey theory. *Ecology* 73, 1530–1535.
- *Bhattarai, B. P. & Kindlmann, P. (2013). Effect of human disturbance on the prey of tiger in the Chitwan National Park implications for park management. Journal of Environmental Management 131, 343–350.
- BIEBER, C. & Ruf, T. (2005). Population dynamics in wild boar Sus scrofa: ecology, elasticity of growth rate and implications for the management of pulsed resource consumers. Journal of Applied Ecology 42, 1203–1213.
- *BISWAS, S. & SANKAR, K. (2002). Prey abundance and food habit of tigers (*Panthera tigris tigris*) in Pench National Park, Madhya Pradesh, India. *Journal of Zoology* **256**, 411–420
- BRODIE, J. F., GIORDANO, A. J. & AMBU, L. (2015). Differential responses of large mammals to logging and edge effects. *Mammalian Biology* 80, 7–13.
- *Brotcorne, F., Maslarov, C., Wandia, I. N., Fuentes, A., Beudels-Jamar, R. C. & Huynen, M. C. (2014). The role of anthropic, ecological, and social factors in sleeping site choice by long-tailed macaques (*Macaca fascicularis*). *American Journal of Primatology* 76, 1140–1150.
- BUENO, C. G., REINÉ, R., ÁLADOS, C. L. & GÓMEZ-GARCÍA, D. (2011). Effects of large wild boar disturbances on alpine soil seed banks. Basic and Applied Ecology 12, 125–133.
- BYWATER, K. A., APOLLONIO, M., CAPPAI, N. & STEPHENS, P. A. (2010). Litter size and latitude in a large mammal: the wild boar *Sus scrofa. Mammal Review* **40**, 212–220.
- *CALDECOTT, J. O. (1983). An ecology study of the pig-tailed macaques in peninsular Malaysia. PhD Thesis: University of Cambridge.
- CASTILLO-CONTRERAS, R., MAGEN, L., BIRTLES, R., VARELA-CASTRO, L., HALL, J. L., CONEJERO, C., AGUILAR, X. F., COLOM-CADENA, A., LAVÍN, S., MENTABERRE, G. & LÓPEZ-OLVERA, J. R. (2022). Ticks on wild boar in the metropolitan area of Barcelona (Spain). Are infected with spotted fever group Rickettsiae. *Transboundary and Emerging Diseases* **69**, e82–e95.
- *CHANNA, P., SOVANNA, P. & GRAY, T. N. E. (2010). Recent camera trap records of globally threatened species from the Eastern Plains Landscape, Mondulkiri. Cambodian Journal of Natural History 2, 87–88.
- CHANTHORN, W., HARTIG, F., BROCKELMAN, W. Y., SRISANG, W., NATHALANG, A. & SANTON, J. (2019). Defaunation of large-bodied frugivores reduces carbon storage in a tropical forest of Southeast Asia. *Scientific Reports* 9, 10015.
- *CHEYNE, S. M. & MACDONALD, D. W. (2011). Wild felid diversity and activity patterns in Sabangau peat-swamp forest, Indonesian Borneo. Orgx 45, 119–124.
- CHOONG, S. S., ARMILADIANA MOHAMAD, M., PENG TAN, L. & HAYATI HAMDAN, R. (2021). The predicament of macaque conservation in Malaysia. In *Managing Wildlife in a Changing World* (ed. J. R. Kideghesho). IntechOpen, London.
- *CLEMENTS, G. R. (2013). The Environmental and Social Impacts of Roads in Southeast Asia. James Cook University, Townsville.
- COLLINS, M. K., MAGLE, S. B. & GALLO, T. (2021). Global trends in urban wildlife ecology and conservation. *Biological Conservation* 261, 109236.

- CROFT, S., FRANZETTI, B., GILL, R. & MASSEI, G. (2020). Too many wild boar? Modelling fertility control and culling to reduce wild boar numbers in isolated populations. *PLoS One* 15, e0238429.
- CUEVAS, M. F., CAMPOS, C. M., OJEDA, R. A. & JAKSIC, F. M. (2020). Vegetation recovery after 11 years of wild boar exclusion in the Monte Desert, Argentina. *Biological Invasions* 22, 1607–1621.
- CURRAN, L. M. & LEIGHTON, M. (2000). Vertebrate responses to spatiotemporal variation in seed production of mast-fruiting Dipterocarpaceae. *Ecological Monographs* 70, 101–128.
- Dehaudt, B., Amir, Z., Decoeur, H., Gibson, L., Mendes, C., Moore, J. H., Nursamsi, I., Sovie, A. & Luskin, M. S. (2022). Common palm civets *Paradoxurus hermaphroditus* are positively associated with humans and forest degradation with implications for seed dispersal and zoonotic diseases. *Journal of Animal Ecology* 91, 794–804.
- Denstedt, E., Porco, A., Hwang, J., Nga, N. T. T., Ngoc, P. T. B., Chea, S., Khammavong, K., Milavong, P., Sours, S., Osbjer, K., Tum, S., Douangngeun, B., Theppanya, W., Van Long, N., Thanh Phuong, N., *et al.* (2021). Detection of African swine fever virus in free-ranging wild boar in Southeast Asia. *Transboundary and Emerging Diseases* **68**, 2669–2675.
- *DINERSTEIN, E. (1989). The foliage-as-fruit hypothesis and the feeding behavior of South Asian ungulates. Biotropica 21, 214.
- DIRZO, R., YOUNG, H. S., GALETTI, M., CEBALLOS, G., ISAAC, N. J. B. & COLLEN, B. (2014). Defaunation in the Anthropocene. *Science* **345**, 401–406.
- Dunn, A., Amir, Z., Decoeur, H., Dehaudt, B., Nursamsi, I., Mendes, C., Moore, J. H., Negret, P. J., Sovie, A. & Luskin, M. S. (2022). The ecology of the banded civet (*Hemigalus derbyanus*) in Southeast Asia with implications for mesopredator release, zoonotic diseases, and conservation. *Ecology and Evolution* 12, e8852.
- *EISENBERG, J. F. & LOCKHART, M. (1972). An ecological reconnaissance of Wilpattu National Park, Ceylon. Smithsonian Contributions to Zoology 101, 1–118.
- ESTES, J. A., TERBORGH, J., BRASHARES, J. S., POWER, M. E., BERGER, J., BOND, W. J., CARPENTER, S. R., ESSINGTON, T. E., HOLT, R. D., JACKSON, J. B. C., MARQUIS, R. J., OKSANEN, L., OKSANEN, T., PAINE, R. T., PIKITCH, E. K., *ET Al.* (2011). Trophic downgrading of planet earth. *Science* 333, 301–306.
- *FAUZI, R., WURYANTO, T., ENDARTO, SUARMADI, F. & TOMONOB, A. (2020). Distribution of long-tailed macaque (*Macaca fascicularis*) in Kelimutu National Park. *IOP Conference Series: Earth and Environmental Science* **591**, 012041.
- FILGUEIRAS, B. K. C., PERES, C. A., MELO, F. P. L., LEAL, I. R. & TABARELLI, M. (2021). Winner-loser species replacements in human-modified landscapes. *Trends in Ecology & Evolution* 36, 545–555.
- FISKE, I. & CHANDLER, R. (2011). Unmarked: an R package for fitting hierarchical models of wildlife occurrence and abundance. Journal of Statistical Software 43, 551–569.
- FLEMMING, S. A., NOL, E., KENNEDY, L. V. & SMITH, P. A. (2019). Hyperabundant herbivores limit habitat availability and influence nest site selection of Arcticbreeding birds. *Journal of Applied Ecology* 56, 976–987.
- FORNACE, K. M., ABIDIN, T. R., ALEXANDER, N., BROCK, P., GRIGG, M. J., MURPHY, A., WILLIAM, T., MENON, J., DRAKELEY, C. J. & COX, J. (2016). Association between landscape factors and spatial patterns of plasmodium knowlesi infections in Sabah, Malaysia. Emerging Infectious Diseases 22, 201–209.
- FRYXELL, J. M., SINCLAIR, A. R. & CAUGHLEY, G. (2014). Wildlife Ecology, Conservation, and Management. John Wiley & Sons, Hoboken, New Jersey.
- FUJINUMA, J. & HARRISON, R. D. (2012). Wild Pigs (Sus scrofa) mediate large-scale edge effects in a lowland tropical rainforest in Peninsular. PLoS One 7, e37321.
- GAYNOR, K. M., BROWN, J. S., MIDDLETON, A. D., POWER, M. E. & BRASHARES, J. S. (2019). Landscapes of fear: spatial patterns of risk perception and response. *Trends in Ecology & Evolution* 34, 355–368.
- GIBB, R., ALBERY, G. F., MOLLENTZE, N., ESKEW, E. A., BRIERLEY, L., RYAN, S. J., SEIFERT, S. N. & CARLSON, C. J. (2022). Mammal virus diversity estimates are unstable due to accelerating discovery effort. *Biology Letters* 18, 20210427.
- GIBB, R., REDDING, D. W., CHIN, K. Q., DONNELLY, C. A., BLACKBURN, T. M., NEWBOLD, T. & JONES, K. E. (2020). Zoonotic host diversity increases in humandominated ecosystems. *Nature* 584, 398–402.
- GIBSON, L. (2011). Possible shift in macaque trophic level following a century of biodiversity loss in Singapore. *Primates* 52, 217–220.
- GIBSON, L., LEE, T. M., KOH, L. P., BROOK, B. W., GARDNER, T. A., BARLOW, J., PERES, C. A., BRADSHAW, C. J. A., LAURANCE, W. F., LOVEJOY, T. E. & SODHI, N. S. (2014). Primary forests are irreplaceable for sustaining tropical biodiversity. *Nature* 505, 710.
- GIBSON, L., LYNAM, A. J., BRADSHAW, C. J. A., HE, F., BICKFORD, D. P., WOODRUFF, D. S., BUMRUNGSRI, S. & LAURANCE, W. F. (2013). Near-complete extinction of native small mammal fauna 25 years after forest fragmentation. *Science* **341**, 1508–1510.
- Goheen, J. R. (2016). Serengeti IV: sustaining biodiversity in a coupled humannatural system. *Journal of Mammalogy* 97, 1001–1002.
- *Gopalaswamy, A. M., Karanth, K. U., Kumar, N. S. & Macdonald, D. W. (2012). Estimating tropical forest ungulate densities from sign surveys using

- abundance models of occupancy: ungulate density estimation using sign surveys. Animal Conservation 15, 669–679.
- Grantham, H. S., Duncan, A., Evans, T. D., Jones, K. R., Beyer, H. L., Schuster, R., Walston, J., Ray, J. C., Robinson, J. G., Callow, M., Clements, T., Costa, H. M., DeGemmis, A., Elsen, P. R., Ervin, J., *et al.* (2021). Anthropogenic modification of forests means only 40% of remaining forests have high ecosystem integrity. *Nature Communications* 12, 592.
- *Grassman, L. I., Haines, A. M., Janecka, J. E. & Tewes, M. E. (2006). Activity periods of photo-captured mammals in north Central Thailand / Périodes d'activité des mammifères photo-capturés en Thilande. *Mammalia* 70, 1–10.
- *Gray, J. (2009). Prey selection by tigers (Panthera tigris tigris) in the Karnali floodplain of Bardia National Park, Nepal. Msc Thesis: Imperial College London.
- *Gray, T. N. E. & Channa, P. (2011). Habitat preferences and activity patterns of the larger mammal community in Phnom Prich Wildlife Sanctuary, Cambodia. *The Raffles Bulletin of Zoology* **52**, 311–318.
- *GRAY, T. N. E. (2018). Monitoring tropical forest ungulates using camera-trap data. Journal of Zoology 305, 173–179.
- *Gray, T. N. E., Phan, C., Pin, C. & Prum, S. (2012). Establishing a monitoring baseline for threatened large ungulates in eastern Cambodia. *Wildlife Biology* 18, 406–413.
- HADDAD, N. M., BRUDVIG, L. A., CLOBERT, J., DAVIES, K. F., GONZALEZ, A., HOLT, R. D., LOVEJOY, T. E., SEXTON, J. O., AUSTIN, M. P., COLLINS, C. D., COOK, W. M., DAMSCHEN, E. I., EWERS, R. M., FOSTER, B. L., JENKINS, C. N., ET AL. (2015). Habitat fragmentation and its lasting impact on Earth's ecosystems. Science Advances 1, 1–10.
- *HAIDIR, I. A., MACDONALD, D. W. & LINKIE, M. (2018). Assessing the spatiotemporal interactions of mesopredators in Sumatra's tropical rainforest. *PLoS One* 13, e0202876.
- HANSEN, M. F., ANG, A., TRINH, T. T. H., SY, E., PARAMASIVAM, S., AHMED, T., DIMALIBOT, J., JONES-ENGEL, L., RUPPERT, N. & GRIFFICEN, C. (2023). *Macaca fascicularis* (amended version of 2022 assessment). In *The IUCN Red List of Threatened Species 2022*. e. T12551A221666136. available at https://dx.doi.org/10.2305/IUCN.UK.2022-2.RLTS.T195351957A221668305.en. Accessed 15.10.2022
- HANSEN, M. F., ELLEGAARD, S., MOELLER, M. M., VAN BEEST, F. M., FUENTES, A., NAWANGSARI, V. A., GROENDAHL, C., FREDERIKSEN, M. L., STELVIG, M., SCHMIDT, N. M., TRAEHOLT, C. & DABELSTEEN, T. (2020). Comparative home range size and habitat selection in provisioned and non-provisioned long-tailed macaques (Macaca fascicularis) in Baluran National Park, East Java, Indonesia. Contributions to Zoology 89, 393–411.
- *Hansen, M. F., Nawangsari, V. A., Beest, F. M., Schmidt, N. M., Fuentes, A., Traeholt, C., Stelvig, M. & Dabelsteen, T. (2019). Estimating densities and spatial distribution of a commensal primate species, the long-tailed macaque (Macaca fascicularis). Conservation Science and Practice 1, 1–10.
- *HAQUE, M. N. (1990). Study on the Ecology of Wild Ungulates of Keoladeo National Park, Bharatpur, Rajasthan. PhD Dissertation: Aligarh Muslim University.
- *HARIHAR, A., PANDAV, B. & GOYAL, S. P. (2009). Responses of tiger (Panthera tigris) and their prey to removal of anthropogenic influences in Rajaji National Park, India. European Journal of Wildlife Research 55, 97–105.
- *Harihar, A., Pandav, B. & Goyal, S. P. (2011). Responses of leopard *Panthera pardus* to the recovery of a tiger *Panthera tigris* population. *Journal of Applied Ecology* **48**, 806–814.
- HARRISON, R. D., SREEKAR, R., BRODIE, J. F., BROOK, S., LUSKIN, M., O'KELLY, H., RAO, M., SCHEFFERS, B. & VELHO, N. (2016). Impacts of hunting on tropical forests in Southeast Asia: hunting in tropical forests. *Conservation Biology* 30, 972–981.
- *Harrison, R. D., Tan, S., Plotkin, J. B., Slik, F., Detto, M., Brenes, T., Itoh, A. & Davies, S. J. (2013). Consequences of defaunation for a tropical tree community. *Ecology Letters* 16, 687–694.
- HENDRY, A., AMIR, Z., DECOEUR, H., MENDES, C. P., MOORE, J. H., SOVIE, A. & LUSKIN, M. S. (2023). Marbled cats in Southeast Asia: are diurnal and semiarboreal felids at greater risk from human disturbances? *Ecosphere* 14, e4338.
- HRAZDILOVÁ, K., LESICZKA, P. M., BARDOŇ, J., VYROUBALOVÁ, S., SIMEK, B., ZUREK, L. & MODRÝ, D. (2021). Wild boar as a potential reservoir of zoonotic tick-borne pathogens. *Ticks and Tick-borne Diseases* 12, 101558.
- ICKES, K. (2001). Hyper-abundance of native wild pigs (Sus scrofa) in a lowland dipterocarp rain forest of Peninsular Malaysia. Biotropica 33, 682–690.
- ICKES, K., DEWALT, S. J. & APPANAH, S. (2001). Effects of native pigs (Sus scrofa) on woody understorey vegetation in a Malaysian lowland rain forest. Journal of Tropical Ecology 17, 711–710.
- ILHAM, K., RIZALDI, R., NURDIN, J. & TSUJI, Y. (2017). Status of urban populations of the long-tailed macaque (*Macaea fascicularis*) in West Sumatra, Indonesia. *Primates* 58, 295–305.
- ILSE, L. M. & HELLGREN, E. C. (1995). Spatial use and group dynamics of sympatric collared peccaries and feral hogs in southern Texas. *Journal of Manualogy* 76, 993–1002.
- *INAYATULLAH, C. (1973). Wild Boar in West Pakistan. Pakistan Forest Institute, Pakistan.

- IUCN (2019). Manis javanica. In The IUCN Red List of Threatened Species 2019: e.T12763A123584856 (eds D. CHALLENDER, D. H. A. WILLCOX, E. PANJANG, N. LIM, H. NASH, S. HEINRICH and J. CHONG). International Union for Conservation of Nature, Electronic file available at https://dx.doi.org/10.2305/IUCN.UK. 2019-3.RLTS.T12763A123584856.en. Accessed 15.10.2022
- IVEY, M. R., COLVIN, M., STRICKLAND, B. K. & LASHLEY, M. A. (2019). Reduced vertebrate diversity independent of spatial scale following feral swine invasions. *Ecology and Evolution* 9, 7761–7767.
- JANZEN, D. H. (1974). Tropical Blackwater rivers, animals, and mast fruiting by the Dipterocarpaceae. Biotropica 6, 1–10.
- *JENKS, K. E., CHANTEAP, P., KANDA, D., PETER, C., CUTTER, P., REDFORD, T., ANTONY, J. L., HOWARD, J. & LEIMGRUBER, P. (2011). Using relative abundance indices from camera-trapping to test wildlife conservation hypotheses – an example from Khao Yai National Park, Thailand. Tropical Conservation Science 4, 113–131.
- JIA, S., WANG, X., YUAN, Z., LIN, F., YE, J., HAO, Z. & LUSKIN, M. S. (2018). Global signal of top-down control of terrestrial plant communities by herbivores. *Proceedings* of the National Academy of Sciences 115, 6237–6242.
- *JOHNSINGH, A. J. T. (1983). Large mammalian prey-predators in Bandipu. Journal of the Bombay Natural History Society. 80, 1-57.
- José-Domínguez, J. M., Savini, T. & Asensio, N. (2015). Ranging and site fidelity in northern pigtailed macaques (*Macaca leonina*) over different temporal scales. *American Journal of Primatology* 77, 841–853.
- *KAMLER, J. F., JOHNSON, A., VONGKHAMHENG, C. & BOUSA, A. (2012). The diet, prey selection, and activity of dholes (Cuon alpinus). in northern Laos. Journal of Mammalogy 93, 627–633.
- *Kapfer, P. M., Streby, H. M., Gurung, B., Simcharoen, A., McDougal, C. C. & Smith, J. L. D. (2011). Fine-scale spatio-temporal variation in tiger *Panthera tigris* diet: effect of study duration and extent on estimates of tiger diet in Chitwan National Park, Nepal. *Wildlife Biology* 17, 277–285.
- *KARANTH, K. U., NICHOLS, J. D., KUMAR, N. S., LINK, W. A. & HINES, J. E. (2004). Tigers and their prey: predicting carnivore densities from prey abundance. *Proceedings of the National Academy of Sciences* 101, 4854–4858.
- *KARANTH, K. U. & SUNQUIST, M. E. (1992). Population structure, density and biomass of large herbivores in the tropical forests of Nagarahole, India. *Journal of Tropical Ecology* 8, 444–451.
- *KARANTH, K. U. & NICHOLS, J. D. (1998). Estimation of tiger densities in India using photographic captures and recaptures. *Ecology* 79, 2852–2862.
- *KARKI, J. B. (2011). Distribution of Small Cats in Chitwan National Park. NTNC, Lalitpur, Nepal. *KAWANISHI, K. & SUNQUIST, M. E. (2004). Conservation status of tigers in a primary
- rainforest of peninsular Malaysia. Biological Conservation 120, 329–344.
 KE, A. & LUSKIN, M. S. (2019). Integrating disparate occurrence reports to map data-poor species ranges and occupancy: a case study of the vulnerable bearded pig Sus barbatus. Oryx 53, 377–387.
- KEULING, O. & LEUS, K. (2019). Sus scrofa. In IUCN Red List of Threatened Species. c. T41775A44141833. available at https://dx.doi.org/10.2305/IUCN.UK.2019-3. RLTS.T41775A44141833.en. Accessed 15.10.2022
- *KITAMURA, S., THONG-AREE, S., MADSRI, S. & POONSWAD, P. (2010). Mammal diversity and conservation in a small isolated forest of southern Thailand. *Raffles Bulletin of Zoology* **58**, 55–70.
- Koh, L. P., Levang, P. & Ghazoul, J. (2009). Designer landscapes for sustainable biofuels. *Trends in Ecology & Evolution* 24, 431–438.
- *Krishnakumar, B. M., Nagarajan, R. & Muthamizh Selvan, K. (2020). Prey selection and food habits of the Tiger *Panthera tigris* (Mammalia: Carnivora: Felidae). in Kalakkad-Mundanthurai Tiger Reserve, southern Western Ghats, India. *Journal of Threatened Taxa* 12, 15535–15546.
- *Kumaraguru, A., Saravanamuthu, R., Brinda, K. & Asokan, S. (2011). Prey preference of large carnivores in Anamalai Tiger Reserve, India. European Journal of Wildlife Research 57, 627–637.
- Kurz, D. J., Connor, T., Brodie, J. F., Baking, E. L., Szeto, S. H., Hearn, A. J., Gardner, P. C., Wearn, O. R., Deith, M. C. & Deere, N. J. (2023). Socio-ecological factors shape the distribution of a cultural keystone species in Malaysian Borneo. *Npj. Biodiversity* 2, 4.
- KURZ, D. J., SAIKIM, F. H., JUSTINE, V. T., BLOEM, J., LIBASSI, M., LUSKIN, M. S., WITHEY, L. S., GOOSSENS, B., BRASHARES, J. S. & POTTS, M. D. (2021). Transformation and endurance of indigenous hunting: Kadazandusun-Murut bearded pig hunting practices amidst oil palm expansion and urbanization in Sabah, Malaysia. *People and Nature* 3, 1078–1092.
- KUZNETSOVA, A., BROCKHOFF, P. B. & CHRISTENSEN, R. H. B. (2017).
 ImerTest package: tests in linear mixed effects models. Journal of Statistical Software 82, e554.
- LAMPERTY, T., CHIOK, W. X., KHOO, M. D., AMIR, Z., BAKER, N., CHUA, M. A., CHUNG, Y. F., CHUA, Y. K., KOH, J. J.-M., LEE, B. P.-H. & LUSKIN, M. S. (2023). Rewilding in Southeast Asia: Singapore as a case study. *Conservation Science and Practice* 5, e12899.
- LAW, D., RUPPERT, N. & HOLZNER, A. (2018). Malaysia's pig-tail macaques eat rats, head first. Science News 194, 1–2.

- Lee, K.-S., Divis, P. C. S., Zakaria, S. K., Matusop, A., Julin, R. A., Conway, D. J., Cox-Singh, J. & Singh, B. (2011). *Plasmodium knowlesi*: reservoir hosts and tracking the emergence in humans and macaques. *PLoS Pathogens* 7, e1002015.
- LEVI, T., KILPATRICK, A. M., MANGEL, M. & WILMERS, C. C. (2012). Deer, predators, and the emergence of Lyme disease. Proceedings of the National Academy of Sciences 109, 10942–10947.
- *Linkie, M. (2006). Monitoring tiger and their prey species in Kerinci Seblat National Park, Indonesia. Online report of the Rufford Grants, Electronic file available at https://conservewildcats.org/ProjectReports/Indonesia/DICEMonitoring.PDF. Accessed 7.9.2022
- LIU, J., MUCKER, E. M., CHAPMAN, J. L., BABKA, A. M., GORDON, J. M., BRYAN, A. V., RAYMOND, J. L. W., BELL, T. M., FACEMIRE, P. R., GOFF, A. J., NALCA, A. & ZENG, X. (2022). Retrospective detection of monkeypox virus in the testes of nonhuman primate survivors. *Nature Microbiology* **8**, 19–29.
- *Lovari, S., Pokheral, C. P., Jnawali, S. R., Fusani, L. & Ferretti, F. (2015). Coexistence of the tiger and the common leopard in a prey-rich area: the role of prey partitioning. *Journal of Zoology* **295**, 122–131.
- LOVE, K., KURZ, D. J., VAUGHAN, I. P., KE, A., EVANS, L. J. & GOOSSENS, B. (2017).
 Bearded pig (Sus barbatus) utilisation of a fragmented forest-oil palm landscape in Sabah, Malaysian Borneo. Wildlife Research 44, 603–612.
- LUSKIN, M. S. & KE, A. (2017). Bearded pig Sus barbatus (Müller, 1838). In Ecology, Conservation and Management of Wild Pigs and Peccaries, pp. 175–183. Cambridge University Press, Cambridge.
- Luskin, M. S., Albert, W. R. & Tobler, M. W. (2017a). Sumatran tiger survival threatened by deforestation despite increasing densities in parks. *Nature Communications* 8, 1–9.
- LUSKIN, M. S., BRASHARES, J. S., ICKES, K., SUN, I. F., FLETCHER, C., WRIGHT, S. J. & POTTS, M. D. (2017b). Cross-boundary subsidy cascades from oil palm degrade distant tropical forests. *Nature Communications* 8, 1–7.
- LUSKIN, M. S., CHRISTINA, E. D., KELLEY, L. C. & POTTS, M. D. (2014). Modern hunting practices and wild meat trade in the oil palm plantation-dominated landscapes of Sumatra, Indonesia. *Human Ecology* 42, 35–45.
- LUSKIN, M. S., ICKES, K., YAO, T. L. & DAVIES, S. J. (2019). Wildlife differentially affect tree and liana regeneration in a tropical forest: an 18-year study of experimental terrestrial defaunation versus artificially abundant herbivores. *Journal of Applied Ecology* 56, 1379–1388.
- LUSKIN, M. S., JOHNSON, D. J., ICKES, K., YAO, T. L. & DAVIES, S. J. (2021a). Wildlife disturbances as a source of conspecific negative density-dependent mortality in tropical trees. *Proceedings of the Royal Society B: Biological Sciences* 288, 20210001.
- Luskin, M.S., Ke, A., Meijaard, E., Gumal, M.T. & Kawanishi, K. (2018). Sus barbatus. IUCN Red List of Threatened Species, e.T41772A123793370.
- LUSKIN, M. S., MEIJAARD, E., SURYA, S., SHEHERAZADE, WALZER, C. & LINKIE, M. (2021b). African Swine Fever threatens Southeast Asia's 11 endemic wild pig species. Conservation Letters 14, e12784.
- LUSKIN, M. S., MOORE, J. H., MENDES, C. P., NASARDIN, M. B., ONUMA, M. & DAVIES, S. J. (2023). The mass mortality of Asia's native pigs induced by African swine fever. Wildlife Letters 1, 1–7.
- LUSKIN, M. S. & POTTS, M. D. (2011). Microclimate and habitat heterogeneity through the oil palm lifecycle. *Basic and Applied Ecology* 12, 540–551.
- *LYNAM, A. J., LAIDLAW, R., WAN NOORDIN, W. S., ELAGUPILLAY, S. & BENNETT, E. L. (2007). Assessing the conservation status of the tiger *Panthera tigris* at priority sites in Peninsular Malaysia. *Orgx* 41, 454–462.
- *MacKenzie, D. & Nichols, J. (2004). Occupancy as a surrogate for abundance estimation. Animal Biodiversity and Conservation 27, 461–467.
- *MADDOX, T., PRIATNA, E. G. & SALAMPESSY, A. (2007). The Conservation of Tigers and Other Wildlife in Oil Palm Plantations. ZSL, Jambi Province, Sumatra.
- MAGNUS, P. V., ANDERSEN, E. K., PETERSEN, K. B. & BIRCH-ANDERSEN, A. (2009).
 A pox-like disease in cynomolgus monkeys. Acta Pathologica Microbiologica Scandinavica 46, 156–176.
- *MAJUMDER, A., SANKAR, K., QURESHI, Q. & BASU, S. (2011). Food habits and temporal activity patterns of the Golden jackal *Canis aureus* and the jungle cat *Felis chaus* in Pench Tiger Reserve, Madhya Pradesh. *Journal of Threatened Taxa* 3, 2221–2225.
- *McConkey, K. R. & Chivers, D. J. (2004). Low mammal and hornbill abundance in the forests of Barito ulu, Central Kalimantan, Indonesia. *Oryx* 38, 439–447.
- *McKAY, G. M. (1973). Behavior and ecology of the Asiatic elephant in southeastern Ceylon. Smithsonian Contributions to Zoology 4, 1–113.
- *McShea, W. J., Stewart, C., Peterson, L., Erb, P., Stuebing, R. & Giman, B. (2009). The importance of secondary forest blocks for terrestrial mammals within an acacia/secondary forest matrix in Sarawak, Malaysia. *Biological Conservation* 142, 3108–3119.
- MELLETTI, M. & MEIJAARD, E. (cds) (2017). Ecology, Conservation and Management of Wild Pigs and Peccaries. Cambridge University Press, Cambridge.
- MELTON, C. B., RESIDE, A. E., SIMMONDS, J. S., MCDONALD, P. G., MAJOR, R. E., CRATES, R., CATTERALL, C. P., CLARKE, M. F., GREY, M. J., DAVITT, G., INGWERSEN, D., ROBINSON, D. & MARON, M. (2021). Evaluating the evidence of culling a native species for conservation benefits. *Conservation Science and Practice* 3, e549.

- MEYER, S. T., LEAL, I. R. & WIRTH, R. (2009). Persisting hyper-abundance of leafcutting ants (Atta spp.). at the edge of an old Atlantic forest fragment. Biotropica 41, 711–716.
- MIETTINEN, J., SHI, C. & LIEW, S. C. (2016). 2015 land cover map of Southeast Asia at 250 m spatial resolution. *Remote Sensing Letters* 7, 701–710.
- *Mondal, K., Gupta, S., Qureshi, Q. & Sankar, K. (2011). Prey selection and food habits of leopard (*Panthera pardus fusca*) in Sariska Tiger Reserve, Rajasthan, India. *Mammalia* 75, 201–205.
- Moore, J. H., Palmeirim, A. F., Peres, C. A., Ngoprasert, D. & Gibson, L. (2022). Invasive rat drives complete collapse of native small mammal communities in insular forest fragments. *Current Biology* **32**, 2997–3004.e2.
- MOORE, J. H., SITTIMONGKOL, S., CAMPOS-ARCEIZ, A., SUMPAH, T. & EICHHORN, M. P. (2016). Fruit gardens enhance mammal diversity and biomass in a Southeast Asian rainforest. *Biological Conservation* **194**, 132–138.
- Mori, E., Lazzeri, L., Ferretti, F., Gordigiani, L. & Rubolini, D. (2021). The wild boar *Sus scrofa* as a threat to ground-nesting bird species: an artificial nest experiment. *Journal of Zoology* **314**, 311–320.
- MOYES, C. L., HENRY, A. J., GOLDING, N., HUANG, Z., SINGH, B., BAIRD, J. K., NEWTON, P. N., HUFFMAN, M., DUDA, K. A., DRAKELEY, C. J., ELYAZAR, I. R. F., ANSTEY, N. M., CHEN, Q., ZOMMERS, Z., BHATT, S., ET AL. (2014). Defining the geographical range of the *Plasmodium knowlesi* reservoir. *PLoS Neglected Tropical Diseases* 8, e2780.
- *Muhd Sahimi, H. N., Zawawi, Z. A., Selat, B., Khalid, N. M., Magintan, D., Abdul Rahman, M. T. & Nor, S. M. (2020). Diversity and distribution of primates in the Gunung Basur Permanent Forest Reserve. *IOP Conference Series: Earth and Environmental Science* 549, 012051.
- *MUTHAMIZH SELVAN, K., LYNGDOH, S., GOPI, G. V., HABIB, B. & HUSSAIN, S. A. (2014). Population densities, group size and biomass of ungulates in a lowland tropical rainforest forest of the eastern Himalayas. *Acta Ecologica Sinica* 34, 219–224.
- Mysterud, A. & Rolandsen, C. M. (2019). Fencing for wildlife disease control. Journal of Applied Ecology 56, 519–525.
- Nakashima, Y. & Sukor, J. A. (2010). Importance of common palm civets (*Paradoxurus hermaphroditus*) as a long-distance disperser for large-seeded plants in degraded forests. *Trobics* 18: 221–229.
- *Novarino, W. (2005). Population monitoring and study of daily activities of Malayan tapir (*Tapirus indicus*). Final report to *Rufford Small Grant*, available at https://ruffordorg.s3.amazonaws.com/media/project_reports/2-18.07.06%20Detailed%20Final%20Report.pdf
- Nursamsi, I., Moore, J. H., Amir, Z. & Luskin, M. S. (2023). Sunda pangolins show inconsistent responses to disturbances across multiple scales. *Wildlife Letters* 1, 1–9.
- *O'BRIEN, T. G., KINNAIRD, M. F. & WIBISONO, H. T. (2003). Crouching tigers, hidden prey: Sumatran tiger and prey populations in a tropical forest landscape. *Animal Conservation* 6, 131–139.
- O'BRYAN, C. J., PATTON, N. R., HONE, J., LEWIS, J. S., BERDEJO-ESPINOLA, V., RISCH, D. R., HOLDEN, M. H. & McDonald-Madden, E. (2021). Unrecognized threat to global soil carbon by a widespread invasive species. *Global Change Biology* 28, 877–882.
- *O'KELLY, H. & NUT, M. H. (2010). Monitoring of Ungulate, Primate and Peafowl Populations Using Line Transect Surveys in Seima Protection Forest, Cambodia 2005–2010. Wildlife Conservation Society Cambodia, Phnom Penh.
- *OI, T. (1990). Population organization of wild pig-tailed macaques (Macaca nemestrina nemestrina) in West Sumatra. Primates 31, 15–31.
- *Oksanen, J., Blanchet, F. G., Kindt, R., Legendre, P. & O'Hara, R. B. (2016). Vegan: community ecology package. *R package 2.3-3*.
- *ONOGUCHI, G. & MATSUBAYASHI, H. (2008). Comparative study on mammalian fauna in different harvesting intensities with reduced-impact and conventional logging in Sabah, Malaysia. In *Effects of Forest Use on Biological Community*, pp. 133– 140. Nakanishi Printing Company. Kyoto, Japan.
- ORO, D., GENOVART, M., TAVECCHIA, G., FOWLER, M. S. & MARTÍNEZ-ABRAÍN, A. (2013). Ecological and evolutionary implications of food subsidies from humans. *Ecology Letters* 16, 1501–1514.
- PERES, C. A. (2001). Synergistic effects of subsistence hunting and habitat fragmentation on Amazonian forest vertebrates. Conservation Biology 15, 1490–1505.
- PLOWRIGHT, R. K., PARRISH, C. R., McCALLUM, H., HUDSON, P. J., Ko, A. I., GRAHAM, A. L. & LLOYD-SMITH, J. O. (2017). Pathways to zoonotic spill over. Nature Reviews Microbiology 15, 502–510.
- Priston, N. E. C. & McLennan, M. R. (2013). Managing umans, managing macaques: human—macaque conflict in Asia and Africa. In *The Macaque Connection* (eds S. Radhakrishna, M. A. Huffman and A. Sinha), pp. 225–250. Springer, New York, New York, NY.
- RAE, L. F., WHITAKER, D. M. & WARKENTIN, I. G. (2014). Multiscale impacts of forest degradation through browsing by hyperabundant moose (*Alees alees*). On songbird assemblages. *Diversity and Distributions* 20, 382–395.
- *RAMESH, T., SNEHALATHA, V., SANKAR, K. & QURESHI, Q. (2009). Food habits and prey selection of tiger and leopard in Mudumalai Tiger Reserve, Tamil Nadu, India. Scientific Transactions in Environment and Technovation 2, 170–181.

- *RAYAN, D. M. (2007). Tiger Monitoring Study in Gunung Basor Forest Reserve, Jeli, Kelantan: March 2007. WWF, WWF-Malaysia, Petaling Jaya, Malaysia.
- RAYAN, D. M. & LINKIE, M. (2016). Managing conservation flagship species in competition: tiger, leopard and dhole in Malaysia. Biological Conservation 204, 360–366.
- *RAYAN, M. & LINKIE, M. (2020). Managing threatened ungulates in logged-primary forest mosaics in Malaysia. PLoS One 15, e0243932.
- REIDY, M. M., CAMPBELL, T. A. & HEWITT, D. G. (2008). Evaluation of electric fencing to inhibit feral pig movements. Journal of Wildlife Management 72, 1012–1018.
- *REZA, A., FEEROZ, M. & ISLAM, M. A. (2002). Prey species density of Bengal tiger in the Sundarbans. Journal of the Asiatic Society of Bangladesh, Science 28, 35–42.
- *RIJKSEN, H. D. (1978). A Field Study on Sumatran Orang Utans (Pongo Pygmaeus Abelii Lesson 1827): Ecology, Behaviour and Conservation. Wageningen, Landbouwhogeschool Wageningen.
- *RILEY, C. M., JAYASRI, S. L. & GUMERT, M. D. (2015). Results of a nationwide census of the long-tailed macaque (*Macaca fascicularis*) population of Singapore. *Raffles Bulletin of Zoology* **63**, 503–515.
- *ROSTRO-GARCÍA, S., KAMLER, J. F., CROUTHERS, R., SOPHEAK, K., PRUM, S., IN, V., PIN, C., CARAGIULO, A. & MACDONALD, D. W. (2018). An adaptable but threatened big cat: density, diet and prey selection of the Indochinese leopard (Panthera pardus delacouri). in eastern Cambodia. Royal Society Open Science 5, 171187.
- ROYLE, J. A. (2004). N-mixture models for estimating population size from spatially replicated counts. Biometrics 60, 108–115.
- RUPPERT, N., HOLZNER, A., HANSEN, M. F., ANG, A. & JONES-ENGEL, L. (2022). Macaca nemestrina. In *IUCN Red List of Threatened Species*. e.T12555A215350982. available at https://dx.doi.org/10.2305/IUCN.UK.2022-1.RLTS.T12555A215350982.en. Accessed 15.10.2022
- RUPPERT, N., HOLZNER, A., SEE, K. W., GISBRECHT, A. & BECK, A. (2018). Activity budgets and habitat use of wild southern pig-tailed macaques (*Macaca nemestrina*) in oil palm plantation and forest. *International Journal of Primatology* 39, 237–251.
- RUPPERT, N., MANSOR, A. & SHAHRUL ANUAR, M. S. (2014). A key role of the southern pig-tailed macaque *Macaca nemestrina* (Linnaeus) in seed dispersal of nonclimbing rattans in peninsular Malaysia. *Asian Primates Journal* 4, 41–50.
- *Sankar, K., Qureshi, Q., Nigam, P., Malik, P. K., Sinha, P. R., Mehrotra, R. N., Gopal, R., Bhattacharjee, S., Mondal, K. & Gupta, S. (2010). Monitoring of reintroduced tigers in Sariska Tiger Reserve, Western India: preliminary findings on home range, prey selection and food habits. *Tropical Conservation Science* 3, 301–318.
- *Santiapillai, C., Chambers, M. R. & Ishwaran, N. (1982). The leopard *Panthera pardus fusca* (Meyer 1794) in the Ruhuna National Park, Sri Lanka, conservation. *Biological Conservation* 23, 5–14.
- *Schaller, G. B. (1967). The Deer and the Tiger: A Study of Wildlife in India. University of Chicago Press, Chicago.
- *SEIDENSTICKER, J. (1976). On the ecological separation between tigers and leopards. Biotropica 8, 225–234.
- SETIADI, W., SUDOYO, H., TRIMARSANTO, H., SIHITE, B. A., SARAGIH, R. J., JULIAWATY, R., WANGSAMUDA, S., ASIH, P. B. S. & SYAFRUDDIN, D. (2016). A zoonotic human infection with simian malaria, plasmodium knowlesi, in Central Kalimantan, Indonesia. Malaria Journal 15, 218.
- *Sha, J. C. M., Gumert, M. D., Lee, B. P. Y.-H., Fuentes, A., Rajathurai, S., Chan, S. & Jones-Engel, L. (2009). Status of the long-tailed macaque *Macaca fascicularis* in Singapore and implications for management. *Biodiversity and Conservation* 18, 2909–2926.
- *Sha, J. C. M. & Hanya, G. (2013). Diet, activity, habitat use, and ranging of two neighboring groups of food-enhanced long-tailed macaques (*Macaca fascicularis*). *American Journal of Primatology* **75**, 581–592.
- SHAH, H., HUXLEY, P., ELMES, J. & MURRAY, K. (2018). Agricultural land use and infectious disease risks in Southeast Asia: a systematic review and meta-analyses. The Lancet Planetary Health 2. S20.
- SHELTON, A. L., HENNING, J. A., SCHULTZ, P. & CLAY, K. (2014). Effects of abundant white-tailed deer on vegetation, animals, mycorrhizal fungi, and soils. Forest Ecology and Management 320, 39–49.
- *SPILLETT, J. J. (1967a). A report on wildlife surveys in North India and southern Nepal: the Jaldapara wildlife sanctuary, West Bengal. The Journal of the Bombay Natural History Society 63, 534–556.
- *SPILLETT, J. J. (1967b). A report on wildlife surveys in North India and southern Nepal: the Kaziranga wildlife sanctuary, Assam. The Journal of the Bombay Natural History Society 63, 494–528.
- *SPILLETT, J. J. (1967c). A report on wildlife surveys in North India and southern Nepal: the large mammals of the Keoladeo Ghana sanctuary, Rajasthan. *Journal of* the Bombay Natural History Society 63, 602–607.
- *SRIKOSAMATARA, S. (1993). Density and biomass of large herbivores and other mammals in a dry tropical forest, western Thailand. *Journal of Tropical Ecology* 9, 33–43.
- *SRIVASTAVA, T. & KHAN, A. (2009). Population status and habitat use of wild pigs (Sus scrofa) in Keoladeo National Park, Bharatpur, Rajasthan, India. Journal of the Bombay Natural History Society 106, 298–304.

- *SUNARTO, S. D. (2011). Ecology and restoration of Sumatran tigers in forest and plantation landscapes. Dissertation: Virginia Polytechnic Institute and State University.
- *TAKEUCHI, Y., MURAOKA, H., YAMAKITA, T., KANO, Y., NAGAI, S., BUNTHANG, T., COSTELLO, M. J., DARNAEDI, D., DIWAY, B., GANYAI, T., GRUDPAN, C., HUGHES, A., ISHII, R., LIM, P. T., MA, K., ET AL. (2021). The Asia-Pacific Biodiversity Observation Network: 10-year achievements and new strategies to 2030. Ecological Research 36, 232–257.
- *TAN, C. K. W., ROCHA, D. G., CLEMENTS, G. R., BRENES-MORA, E., HEDGES, L., KAWANISHI, K., MOHAMAD, S. W., MARK RAYAN, D., BOLONGON, G., MOORE, J., WADEY, J., CAMPOS-ARCEIZ, A. & MACDONALD, D. W. (2017). Habitat use and predicted range for the mainland clouded leopard Neofelis nebulosa in Peninsular Malaysia. Biological Conservation 206, 65–74.
- TAYLOR, R. A., RYAN, S. J., BRASHARES, J. S. & JOHNSON, L. R. (2016). Hunting, food subsidies, and mesopredator release: the dynamics of crop-raiding baboons in a managed landscape. *Ecology* 97, 951–960.
- TERBORGH, J. & ESTES, J. A. (2013). Trophic Cascades: Predators, Prey, and the Changing Dynamics of Nature. Island Press, Washington, D.C.
- THORNTON, D. H., BRANCH, L. C. & SUNQUIST, M. E. (2011). The influence of landscape, patch, and within-patch factors on species presence and abundance: a review of focal patch studies. *Landscape Ecology* **26**, 7–18.
- VALENTE, A. M., ACEVEDO, P., FIGUEIREDO, A. M., FONSECA, C. & TORRES, R. T. (2020). Overabundant wild ungulate populations in Europe: management with consideration of socio-ecological consequences. *Mammal Review* 50, 353–366.
- *VAN SCHAIK, C. P. & GRIFFITHS, M. (1996). Activity periods of Indonesian rain forest mammals. *Biotropica* 28, 105.
- *VONGKHAMHENG, C., JOHNSON, A. & SUNQUIST, M. E. (2013). A baseline survey of ungulate abundance and distribution in northern Lao: implications for conservation. Orix 47, 544–552.
- *WANG, S. W. (2010). Estimating population densities and biomass of ungulates in the temperate ecosystem of Bhutan. Onx 44, 376–382.
- *Wegge, P., Odden, M., Pokharel, C. P. & Storaas, T. (2009). Predator-prey relationships and responses of ungulates and their predators to the establishment of protected areas: a case study of tigers, leopards and their prey in Bardia National Park, Nepal. *Biological Conservation* 142, 189–202.
- *Wibisono, H. T., Figel, J. J., Arif, S. M., Ario, A. & Lubis, A. H. (2009). Assessing the Sumatran tiger *Panthera tigris sumatrae* population in Batang Gadis National Park, a new protected area in Indonesia. *Orpx* 43, 634.
- WILLIAMS, P. J., ONG, R. C., BRODIE, J. F. & LUSKIN, M. S. (2021). Fungi and insects compensate for lost vertebrate seed predation in an experimentally defaunated tropical forest. *Nature Communications* 12, 1650.
- WILSON, G. R. & EDWARDS, M. (2019). Professional kangaroo population control leads to better animal welfare, conservation outcomes and avoids waste. *Australian Zoologist* 40, 181–202.
- *YANUAR, A., CHIVERS, D., SUGARDJITO, J., MARTYR, D. & HOLDEN, J. (2009). The population distribution of pig-tailed macaque (*Macaca fascicularis*) in West central Sumatra, Indonesia. *Asian Primates Journal* 1, 1–6.
- Yu, J., Lv, X., Yang, Z., Gao, S., Li, C., Cai, Y. & Li, J. (2018). The main risk factors of Nipah disease and its risk analysis in China. Viruses 10, 572.
- *YUE, S., BRODIE, J. F., ZIPKIN, E. F. & BERNARD, H. (2015). Oil palm plantations fail to support mammal diversity. *Ecological Applications* 25, 2285–2292.

X. SUPPORTING INFORMATION

Additional supporting information may be found online in the Supporting Information section at the end of the article.

- **Fig. S1.** Forest distribution across Southeast Asia and showing percentage of forest within 2 km of an edge per country (A), the Forest Landscape Integrity Index (FLII) used in our analyses (B), the IUCN distribution maps within Southeast Asia, of wild boars (C), pig-tailed macaques (D), bearded pigs (E), and long-tailed macaques (F).
- **Table S1.** Literature review of density estimates for long-tailed macaque, pig-tailed macaque and wild boar with corresponding Forest Landscape Integrity Index (FLII) value.

- **Table S2.** Capture rates of long-tailed macaque, pig-tailed macaque, wild boar and bearded pig with corresponding data sources and oil palm landscape values.
- **Table S3.** Capture rates of long-tailed macaque, pig-tailed macaque, wild boar and bearded pig with corresponding data sources and Forest Landscape Integrity Index (FLII) values.
- **Table S4.** Covariates used for generating species abundance estimates.
- **Fig. S2.** Study sites (A), schematic showing how habitat covariates were extracted in given radius around each camera or study centroid (B), description of the two types of scales of camera trap data reviewed (C), and the two analytical modelling approaches employed (D).
- **Table S5.** Linear mixed model (LMM) output for individual macaque species density estimates for Forest Landscape Integrity Index (FLII).
- **Table S6.** Study site characteristics for new camera trapping. **Appendix S1.** Supplementary methods.
- **Fig. S3.** Example from Lambir Hills National Park, Malaysia showing how camera trap locations were resampled into 0.86 km² hexagonal grid cells used as the sampling units in the detection history matrix in the N-mixture models.
- **Table S7.** N-mixture modelling of estimated abundance with confidence intervals (CI) and minimum/maximum estimates for long-tailed macaque, pig-tailed macaque, wild boar, and bearded pig.
- **Fig. S4.** Linear mixed-effects model (LMER) outputs for (A) wild boar and (B) macaque densities in response to degraded Forest Landscape Integrity Index (FLII 0 to <7) and intact (FLII 7–10) landscapes.
- **Table S8.** Linear mixed model (LMM) outputs with relative abundance index (RAI) estimates, standard errors and statistical significance in low (<1%) and high oil palm (>20%) landscapes and intact *versus* degraded forest landscapes for long-tailed macaque, pig-tailed macaque, wild boar, bearded pig, other macaque species, and all other species.
- **Table S9.** Total estimated relative abundance index (RAI) and percentage dominance of pigs and macaques (combined) [see Table S8 for linear mixed model (LMM) estimates] in low (<1%) and high oil palm (>20%) landscapes and intact [Forest Landscape Integrity Index (FLII) 7–10] *versus* degraded (FLII 0 to <7) forest landscapes.
- **Fig. S5.** Box plots of relative abundance index (RAI) comparing between degraded [Forest Landscape Integrity Index (FLII) 0 to <7] and intact landscapes (FLII 7–10) for (A) wild boar, (B) bearded pig, (C) long-tailed macaque and (D) pigtailed macaque.
- **Fig. S6.** Box plots comparing relative abundance index (RAI) between landscapes with low (<1%) and high (>20%) oil palm cover for wild boar (A), bearded pig (B), long-tailed macaque (C) and pig-tailed macaque (D).

(Received 15 November 2022; revised 26 May 2023; accepted 30 May 2023)